# 2 Ac.-NW CORNER IH 35 & SOMERSET

### NORTHWEST CORNER OF IH 35 & SOMERSET RD.

LOCATION: North side of I.H. 35 – West of Somerset Road

SIZE: TWO Acres – TO BE DIVIDED OUT OF A 24.5 Ac. tract

- **FRONTAGE:** Approximately 160" on the north side of I.H. 35 Access Rd. Frontage on Somerset Road to be determined by negotiation
- UTILITIES: Sewer: SAWS line under Somerset east of the site Water: 12" SAWS line on IH 35 Electric: CPS line near the site on IH 35 and a line west of the site Gas: CPS line on the south side of IH 35 West of Somerset Please retain an engineer to verify all utilities.
- ZONING: I-1, C3R, AHOD, MAOZ
- AIRPORT: The property is located in the flight pattern of Lackand AFB. Please consult your engineer regarding development restrictions.
- **TAXES:** The property enjoys the benefit of Open Space (1-D1) "Ag Exemption. Any future "rollback" taxes will be the expense of the buyer.

### PRICE: \$871,200

Olson Properties, Inc. ("Olson Properties") has obtained all acreage, frontage, utility, zoning and flood plain information from a variety of sources including the property's owner, city officials and utility purveyors. Olson Properties makes no representations or warranties regarding the validity of this information. Prior to purchasing this property, Olson Properties highly recommends that a prospective buyer take the following actions:

1. Consult an engineer regarding the location, accessibility and capacity of all the property's utilities,

2. Obtain an Environmental Site Assessment, and

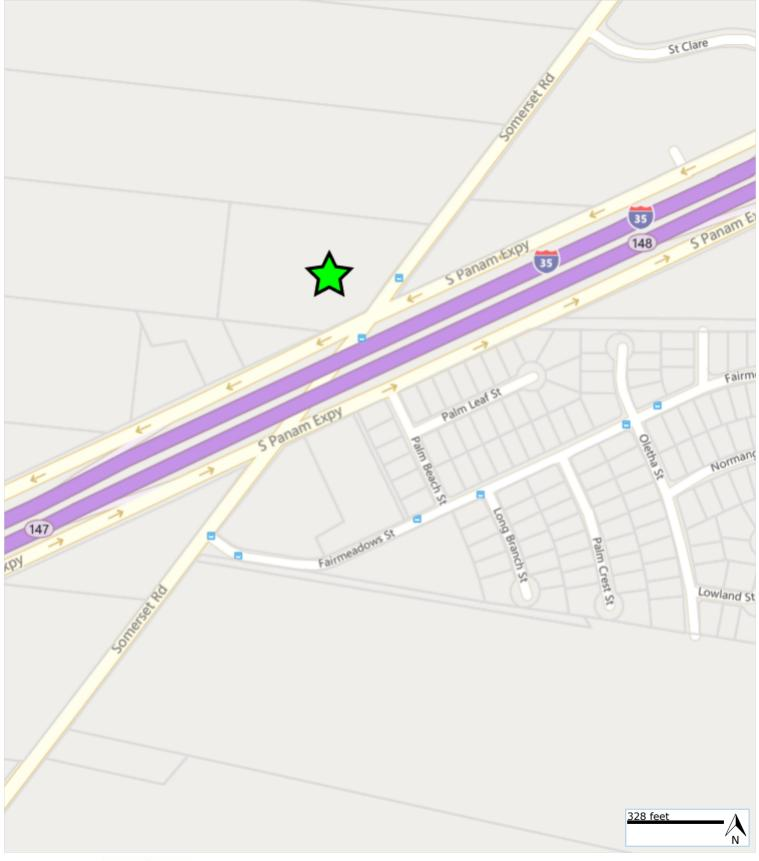
3. Purchase a written Zoning Verification Letter from the appropriate governmental authority if appropriate.



Carl Olson, Sr. CCIM, ALC, GRI - 710-5527 - carl@olsonproperties.com Luke Olson, ALC - 385-6493 - luke@olsonproperties.cm P.O. Box 6125 - San Antonio, Texas 78209 www.olsonproperties.com

THIS PROPERTY INFORMATION WAS OBTAINED FROM SOURCES DEEMED RELIABLE. HOWEVER, OLSON PROPERTIES, INC. MAKES NO GUARANTEES, WARRANTIES, OR REPRESENTATIONS AS TO ITS COMPLETENESS OR ACCURACY. THIS INFORMATION IS SUBJECT TO ERRORS, OMISSIONS, CHANGE OF PRICE OR OTHER CONDITIONS, PRIOR SALE, LEASE OR WITHDRAWAL FROM MARKET WITHOUT NOTICE.

### RICHARD PERSYN ESTATE - CORNER NEIGHBORHOOD ROAD MAP





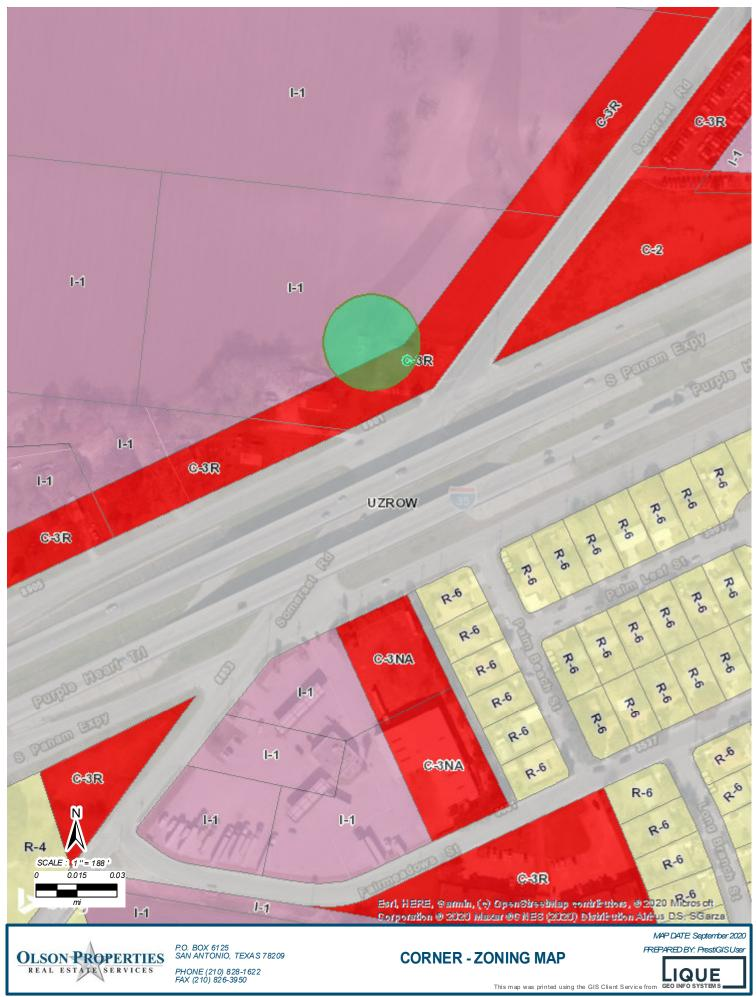
#### **RICHARD PERSYN ESTATE - TWO ACRE CORNER REGIONAL ROAD MAP** Bulverde 87 Fair Oaks Ranch Scenic Oaks Camp Camp Bullis **Timberwood Park** Stanley FOREST AT Garden Ridge STONE OAK Cross Mountain **Grey Forest** 281) LOOP LOOP 87 1604 1604 Hollywood Park Selma Shavano Park EDEN ROCK Hill Country Sche Village Helotes Universal City SHORTS PROVINCIA CORNER Randolph Air Fo VILLAS 87 **Castle Hills** 35 BRAUN STATION LOOP Windcrest 410 Converse LOOP LOOP 1604 410 Leon Valley Balcones Heights Alamo Heights NORTH SAN Kirby **Olmos Park** Fort 281 Sam FWV Houston LOOP 151 90 EASTGATE COOLCREST 410 San Antonio LACKLAND 90 HEIGHTS 87 China Grove Kelly Kelly J.B=San Air 37 Force AFB PHOENIX Antonio-Lackland 130 VALLEY HI Base HOT WELLS Lackland 16 Air 37 Force Base LOOP HE KINGSBOROUGH RIDGE 281 130 181 Von Ormy 3.97 miles Ν



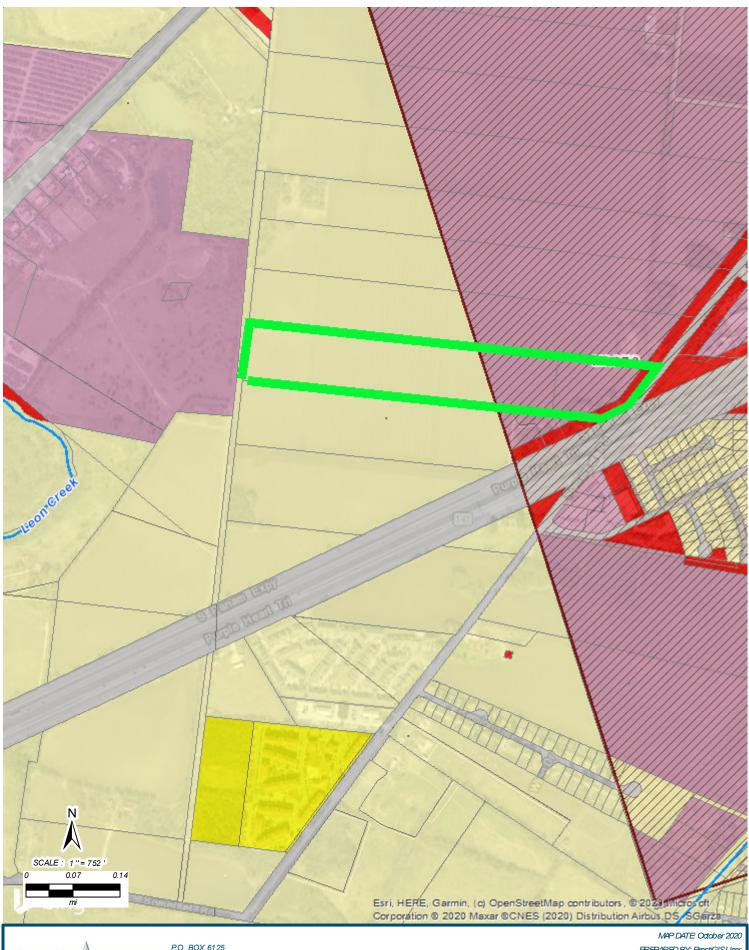
### PERSYN ESTATE - APPROXIMATE DIMENSIONS OF EASTERN 5 AC. TRACT







The information contained here in was obtained from sources deemed reliable; however, LIQUE GIS makes no guarantees, waranties or representations as to fre completeness or accuracy thereof. The presentation of this real estate information is subject to errors omissions change of price; prior sale or lease; or withdrawal without notice.



OLSON PROPERTIES REAL ESTATE SERVICES

P.O. BOX 6125 SAN ANTONIO, TEXAS 78209 PHONE (210) 828-1622 FAX (210) 826-3950

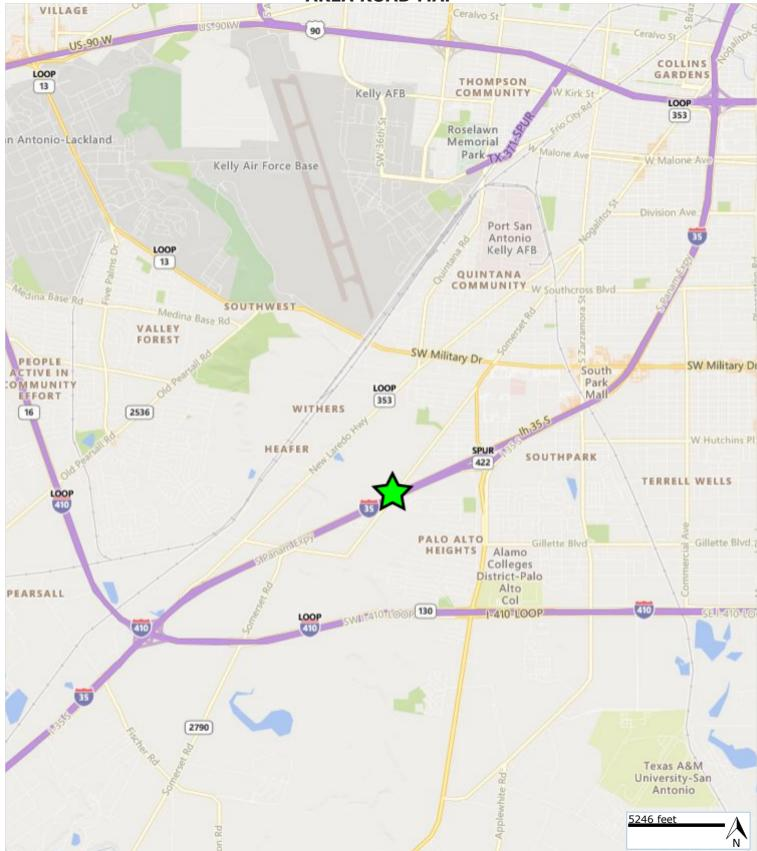
**PERSYN ESTATE - MAOZ** 

MAP DATE Odober 2020 FREPARED BY: PrestiGISUser

The information contained hearin was obtained from sources deemed reliable; however, LIQUE GIS makes no guarantees, warantees or representations as b the completaness or accuracy thereof. The presentation of this real estate information is subject to errors, omissions, change of price, plor sale or lease; or withdrawal without notice

This map was printed using the GIS Client Service from

### RICHARD PERSYN ESTATE - CORNER 2 ACRES AREA ROAD MAP





## NORTHWEST CORNER OF IH 35 AND SOMERSET ROAD

### Notices and Disclaimers by Olson Properties, Inc.

**AMERICANS WITH DISABILITIES ACT DISCLOSURE:** The Americans With Disabilities Act is intended to make many business establishments equally accessible to persons with a variety of disabilities; modifications to real property may be required. State and local laws also may mandate changes. The real estate brokers in this transaction are not qualified to advise you as to what, if any, changes may be required now, or in the future. Owners and tenants should consult the attorneys and qualified design professionals of their choice for information regarding these matters. Real estate brokers cannot determine which attorneys or design professionals have the appropriate expertise in this area.

HAZARDOUS MATERIALS DISCLOSURE: Various materials utilized in the construction of any improvements which may be located on the property could contain materials that have been, or may in the future, be determined to be toxic, hazardous, or undesirable. If present, such substances may need to be specially treated, specially handled, and/or removed from the property. As an example, some electrical transformers and other electrical components can contain PCBs, and asbestos has been used in a wide variety of building components such as fire-proofing, air duct insulation, acoustical tiles, spray-on acoustical materials, linoleum, floor tiles and plaster. Due to current or prior uses, the property or the improvements located thereon may contain materials such as metals, minerals, chemicals, hydrocarbons, biological, or radioactive materials and other substances which are considered, or in the future may be determined to be, toxic waste, hazardous materials, or undesirable substances. Such substances may be contained in above or below-ground containers located on the property in areas which may or may not be accessible or noticeable. Current and future federal, state, and local laws and regulations may require the clean-up of such toxic, hazardous, or undesirable materials at the expense of those persons who in the past, present, or future have had any interest in the property including, but not limited to, current, past, and future owners and users of the property. Sellers/Lessors and Buyers/Tenants are advised to consult with independent counsel of their choice to determine their potential liability with respect to toxic, hazardous, or undesirable materials. Sellers/Lessors and Buyers/Tenants should also consult with legal counsel to determine what provisions regarding toxic, hazardous, or undesirable materials they may want to include in their purchase and sale agreements, leases, options, and other legal documentation related to transactions concerning the property. The real estate salespersons and brokers in this transaction have no expertise with respect to toxic waste, hazardous materials, or undesirable substances which may or may not effect the property. The real estate salespersons and brokers in this transaction have not made, nor will make, any representations, either expressed or implied, regarding the existence or nonexistence of toxic waste, hazardous materials, or undesirable substances in or on the property. Because problems involving toxic waste, hazardous materials, or undesirable substances require specialized training and expertise, it is the responsibility of the Seller/Lessors and Buyers/Tenants to retain such qualified experts as they deem necessary to advise them regarding detection or correction of such matters.

**IRS CODE SECTIONS 1445:** Sale, lease and other transactions can have local, state, and federal tax consequences for the Seller/Lessor and/or Buyer/Tenant. In the event of a sale, Internal Revenue Code Section 1445 requires that all buyers of an interest in any real property located in the United States must withhold an pay over to the Internal Revenue Service (IRS) an amount equal to ten percent (10%) of the gross sales price within ten (10) days of the date of the sale unless the buyer can adequately establish that the seller was not a foreigner, generally by having the seller sign a Non-Foreign Seller Certificate. Note that depending upon the structure of the transaction, the tax withholding liability could exceed the net cash proceeds to be paid to the seller at closing. Consult your tax and legal advisor. Real estate brokers are not qualified to give legal or tax advice of to determine whether any other person is property qualified to provide legal or tax advice.

SELLER/LESSOR	BUYER/TENANT
By:	By:
Title:	Title:
Company:	Company:
Date:	Date:
R E A L	N PROPERTIES ESTATE SERVICES

Office: 210- 828-1622 Ext. 1 - carl@lsonproperties.com



### **Information About Brokerage Services**

Texas law requires all real estate license holders to give the following information about brokerage services to prospective buyers, tenants, sellers and landlords.

### TYPES OF REAL ESTATE LICENSE HOLDERS:

- A BROKER is responsible for all brokerage activities, including acts performed by sales agents sponsored by the broker.
- A SALES AGENT must be sponsored by a broker and works with clients on behalf of the broker.

### A BROKER'S MINIMUM DUTIES REQUIRED BY LAW (A client is the person or party that the broker represents):

- Put the interests of the client above all others, including the broker's own interests;
- Inform the client of any material information about the property or transaction received by the broker;
- Answer the client's questions and present any offer to or counter-offer from the client; and
- Treat all parties to a real estate transaction honestly and fairly.

### A LICENSE HOLDER CAN REPRESENT A PARTY IN A REAL ESTATE TRANSACTION:

**AS AGENT FOR OWNER (SELLER/LANDLORD):** The broker becomes the property owner's agent through an agreement with the owner, usually in a written listing to sell or property management agreement. An owner's agent must perform the broker's minimum duties above and must inform the owner of any material information about the property or transaction known by the agent, including information disclosed to the agent or subagent by the buyer or buyer's agent.

**AS AGENT FOR BUYER/TENANT:** The broker becomes the buyer/tenant's agent by agreeing to represent the buyer, usually through a written representation agreement. A buyer's agent must perform the broker's minimum duties above and must inform the buyer of any material information about the property or transaction known by the agent, including information disclosed to the agent by the seller or seller's agent.

**AS AGENT FOR BOTH** - **INTERMEDIARY**: To act as an intermediary between the parties the broker must first obtain the written agreement of *each party* to the transaction. The written agreement must state who will pay the broker and, in conspicuous bold or underlined print, set forth the broker's obligations as an intermediary. A broker who acts as an intermediary:

- Must treat all parties to the transaction impartially and fairly;
- May, with the parties' written consent, appoint a different license holder associated with the broker to each party (owner and buyer) to communicate with, provide opinions and advice to, and carry out the instructions of each party to the transaction.
- Must not, unless specifically authorized in writing to do so by the party, disclose:
  - o that the owner will accept a price less than the written asking price;
  - o that the buyer/tenant will pay a price greater than the price submitted in a written offer; and
  - any confidential information or any other information that a party specifically instructs the broker in writing not to disclose, unless required to do so by law.

**AS SUBAGENT:** A license holder acts as a subagent when aiding a buyer in a transaction without an agreement to represent the buyer. A subagent can assist the buyer but does not represent the buyer and must place the interests of the owner first.

### TO AVOID DISPUTES, ALL AGREEMENTS BETWEEN YOU AND A BROKER SHOULD BE IN WRITING AND CLEARLY ESTABLISH:

- The broker's duties and responsibilities to you, and your obligations under the representation agreement.
- Who will pay the broker for services provided to you, when payment will be made and how the payment will be calculated.

**LICENSE HOLDER CONTACT INFORMATION:** This notice is being provided for information purposes. It does not create an obligation for you to use the broker's services. Please acknowledge receipt of this notice below and retain a copy for your records.

Licensed Broker /Broker Firm Name or Primary Assumed Business Name	License No.	Email	Phone
Designated Broker of Firm	License No.	Email	Phone
Licensed Supervisor of Sales Agent/ Associate	License No.	Email	Phone
Sales Agent/Associate's Name	License No.	Email	Phone
Buyer/Te	enant/Seller/Landlord Initials	B Date	-

Information available at www.trec.texas.gov